

# EMERGENCY MANAGEMENT PLAN

# **PURPOSE**

The purpose of this plan is to provide a guide for emergency operations. The plan is intended to assist key city officials and emergency organizations to carry out their responsibilities for the protection of life and property under a wide range of emergency conditions. It emphasizes the coordination, which must exist between government, private and volunteer organizations and the many individuals with emergency operations responsibilities or capabilities.

Although an organization may have the foresight to plan for anticipated situations, such planning is of little worth if the planning is not reduced to written form. Personnel with intimate knowledge of unwritten plans may be unavailable at the very time it becomes necessary to implement them. A written plan will furnish a documentary record, which can be referred to as needed. This documentary record will serve to refresh the knowledge of key individuals and can be used to inform persons who become replacements.

Outside assistance would be available in most major disaster situations affecting the City of Hull. However, even though this plan will define procedures for coordinating such assistance, it is essential for the City of Hull to be prepared to carry out disaster response and short-term recovery actions on an independent basis. The County/City Agreement is on file in the Sioux County Emergency Management Office.

It is possible for a major disaster to occur at any time. In some cases, dissemination of warning and increased preparedness measures may be possible. However, many disaster events can, and will, occur with little or no warning.

Proper implementation of this Plan will reduce or prevent the loss of life and damage to property. Key officials within the City of Hull are aware of the possible occurrence of an emergency or major disaster and their responsibilities in the execution of this Plan, and will fulfill those responsibilities as needed.

Copies of this plan/resource manual will kept in the following locations:

- Hull City Office (2 copies)
- Hull Safety Complex (2 copies)
- City car
- Sioux County Emergency Management office in Orange City
- Rock Valley Fire Department (Mutual Aid)
- City of Rock Valley

# **EMERGENCY MANAGMENT COMMITTEE**

MAYOR, Roger Buys

Home – 439-1418

Cell - 470-3545

CITY ADMINISTRATOR, Jim Collins

Cell – 441-9409

Work – 439-1521

CITY CLERK, Dwayne Bonestroo

Cell – 441-2961

Work – 439-1521

FIRE CHIEF, Greg Van Roekel - 470-0924

EMS PRESIDENT, Rick Kattenburg - 541-7313

OFFICE ASSISTANT, Denise Keizer

Cell - 301-8727

Work - 439-1521

# **HULL FIRE DEPARTMENT:**

Chief	Greg Van Roekel	470-0924
Assistant Chief	Mike Van Otterloo	470-5700
Assistant Chief	Ron Hoksbergen	470-3146
Secretary/Treasurer	Evan Wielenga	470-2570

# **HULL EMS ASSOCIATION:**

President	Rick Kattenberg	541-7313
Vice President	Cory De Wit	470-4333
Treasurer	Jeff Verdoorn	470-5825
Secretary	Wanda Oostra	441-5214

### **COMMAND CENTER**

The Command Center will be located at the **Hull Safety Complex** located at 920 Division Street. In the event the Hull Safety Complex is incapacitated or unavailable, other possible command center locations could be:

- Hull City Offices
- Western Christian High School

# INITIAL SIZE UP

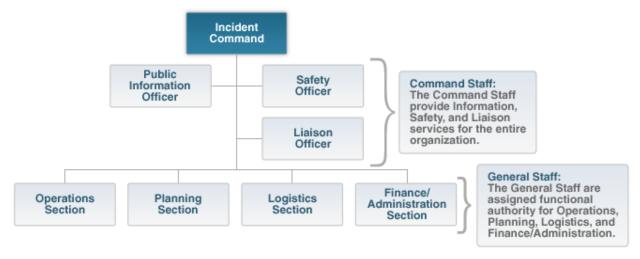
- The first item of necessity after a storm will be **search and rescue** and getting a route opened to move victims to medical care.
- In the event of a disaster, as personnel in the field (storm spotters) return to town they should notify the Command Center as to:
  - The initial impact of the disaster (size and area)
  - O Which roads are passible within the affected area
  - Need for mutual aid
- Scene Safety needs to be of primary importance. Public Utilities (electric, gas, water) that pose danger to rescuers or the general public should be turned off in areas affected by the disaster.

# **DIRECTION AND CONTROL**

In case of a major storm or disaster the Emergency Management Committee should be contacted immediately.

- If individual committee members are unavailable, the list of the committee members will be used in succession of most available person.
- All personnel will meet at the Command Center.

**Incident Command System (ICS)** will be established as quickly as possible once the determination of a major disaster has been made.



# **Initial Members of Incident Command Team**

Incident Commander		Fire Chief	Greg Van Roekel
	(or)	Assistant Fire Chief	Mike Van Otterloo
Public Information Officer		Mayor	Roger Buys
	(or)	City Administrator	Jim Collins
Safety Officer		.EMS President	Rick Kattenburg
	(or)	<b>EMS Vice President</b>	Cory De Wit
Liaison Officer		Fire Dept. Secretary	Evan Wielenga
	(or)	EMS Secretary	Wanda Oostra
Operations Section Chief		Assistant Fire Chief	Ron Hoksbergen
	(or)	Fire Captain	Brad Kats
Planning Section Chief		. City Council Street & Storr	n Les Van Roekel
	(or)	City Council Utilities	Eric Rankin
Logistics Section Chief		.City Council Public Safety	Mike Broek
	(or)		Joel Leusink
Finance/Administration Chief		City Clerk	Dwayne Bonestroo
	(or)	City Council Finance	Kim Wielenga

### ROLES OF THE INCIDENT COMMAND TEAM

#### **Incident Commander**

- Has overall responsibility for managing the incident.
- Must be fully briefed and should have a written delegation of authority.
- Initially, assigning tactical resources and overseeing operations will be under the direct supervision of the Incident Commander.

#### **Public Information Officer**

Serves as the conduit for information to internal and external stakeholders, including the media
or other organizations seeking information directly from the incident or event.

# **Safety Officer**

 Monitors safety conditions and develops measures for assuring the safety of all assigned personnel.

#### **Liaison Officer**

Serves as the primary contact for supporting agencies assigned to an incident.

### **Operations Section Chief**

- Develops and manages the Operations Section to accomplish the incident objectives set by the Incident Commander.
- Is normally the person with the greatest technical and tactical expertise in dealing with the problem at hand

# **Planning Section Chief**

- Preparing and documenting Incident Action Plans.
- Conducting long-range and/or contingency planning.
- Developing plans for demobilization as the incident winds down.
- Tracking resources assigned to the incident.

### **Logistics Section Chief**

- Obtaining and maintaining essential personnel, equipment, and supplies.
- Providing communication planning and resources.
- Setting up food services.
- Providing transportation.
- Providing medical services to incident personnel.

### **Finance/Administration Section Chief**

- Contract negotiation and monitoring.
- Timekeeping.
- Cost analysis.
- Compensation for injury or damage to property.

# **WEATHER SPOTTERS**

It is the duty of the designated people to report to the command center to be deployed to the assigned locations and stay in communication with the command center. Teams will be assigned in the spring of each year. They would inform the command center if and when the siren should be sounded in case of a tornado.

TEAM #1 – Perkins Corner Area	Darin DeWit & Brad Oostra
TEAM #2 – North Intersection of Hwy 18 & 75	Dan Bonestroo & Rick Kattenburg
TEAM #3 – 2 miles south of Casey's on K52	Brent Kleinwolterink & Evan Wielenga
TEAM #4 – 310 <sup>th</sup> & Ibex Ave (DeJongh's)	Ron Hoksbergen & Jordan Jansma
TEAM #5 – East of Hull (Van's Impl.)	Brian Sipma & Jason Van Maanan
TEAM #6 – 300 <sup>th</sup> St & Hickory Ave (Golf Course)	Dan Poppema & Ryan Kroese
COMMAND CENTER: Office Greg Van Roekel &	Orlin Oostra + FIRE/EMS Staff
SUBS: John Emerick, Austin Vonk, Bryce Veldman, Kyle LeL	oux, Colin Sandbulte

# WATCH/WARNING

To distinguish between "Tornado Watch" and "Tornado Warning", the following will be used:

## **Tornado Watch:**

When the right conditions prevail for the formation of funnel clouds.

# **Tornado Warning:**

When a tornado and/or high winds have been sighted in the area. The City will use its siren system to warn of approaching tornadoes and/or high winds. Should electrical power fail, attempts will be made with the use of other means to warn of impending danger. KSOU (1090am/106.9 fm) radio station of Sioux Center will be used also to notify residents of any danger, or when the weather has cleared.

# All Clear:

The City will notify the public when the weather has cleared. (Sirens **WILL NOT** be used for "All Clear")

# SECURITY, TRAFFIC AND CROWD CONTROL

If a major disaster should occur, it is the responsibility of the following to **block all accessible entrances** into the City and coordinate with the Command Center. Purpose is:

- Establish curfew and closed areas.
- Protection of persons and property.
- Inform Command Center of any hazards hot wires, gas, etc.

Street barricades should be picked up at the Street Department located at 1133 Maple Street

For **closure of the entire community** the follow intersections will be blocked by Law Enforcement or Mutual Aid personnel.

- NW 310<sup>th</sup> Street & Hayes Ave. (1/4 mile north of Trinity High School)
- SW Highway 18 & Harrison Ave (first gravel west of Hull)
- South 330<sup>th</sup> Street & Hickory Ave. (1 mile south of Casey's)
- SE Highway 18 & Ibex Ave. (first gravel east of Hull)
- NE 310<sup>th</sup> Street & Ibex Ave. (Jeff De Jongh Corner)
- North 310<sup>th</sup> Street & Division St. (north edge of Hull)

DO NOT allow anyone into the area unless permission is granted by the Command Center. **Emergency Responders** requested by the Command Center will be allowed into town but MUST REPORT immediately to the command center for identification and instructions.

• Sioux County Sheriff Department	712-737-2280
• Hull Deputies:	
Jamie Van Voorst	
Waylon Pollema	439-1678
Sioux County Communication Center	712-737-3307
• Sioux County Emergency Management	712-737-4010
Nate Huizenga	712-441-6280
Iowa Highway Patrol	800-532-1121
	712-262-1424
• Iowa Department of Natural Resources	
24 hour Emergency Response	515-281-8694
Spencer Office	712-262-3221
• National Guard – (notify Sioux County Emergency I	Management if needed)

# **COMMUNICATIONS**

If telephone or cell phone communication becomes disabled due to the disaster, contact Sioux County Communications.

# Radio Channel Establishment

•	Law Enforcement	Iowa Channel
•	EMS Medical (Triage)	State EMS
•	Search & Rescue	State Fire
•	Staging	City Channel
•	Other Channels	VTech1, VTech2, VTech3

Direct delivered written communication may be required if radio or telecommunication networks are down. **Paper pads and pens** are available from the city office.

# **STAGING AREA**

A staging area will be activated upon the direction of the Incident Command Team. The location will be determined at the time based upon the location of disaster scene, ample parking facilities, and capability for electrical power (or generators).

Possible staging areas are:

- Commerce Center Industrial Park
- HESLA Field
- Western Christian practice field.

Unless there is a major disaster, the staging area will be located at the Hull Safety Complex located at 920 Division Street.

#### EMS TRIAGE AREA

In the event of a mass medical emergency, the command center will establish **ONE triage center** for the community. Possible locations could be:

- Hull Protestant Reformed Church (West) 1006 Hayes Ave.
- Calvary Protestant Reformed Church (East) 2011 2<sup>nd</sup> St.

# **SEARCH AND RESCUE**

It will be the responsibility of the following organizations to locate and aid persons who are lost or trapped as a result of a disaster.

# HULL FIRE DEPARTMENT

Chief,	Greg Van Roekel	470-0924
Assistant Chief	Mike Van Otterloo	470-5700
Assistant Chief	Ron Hoksbergen	470-3146
Secretary	Evan Wielenga	470-2570

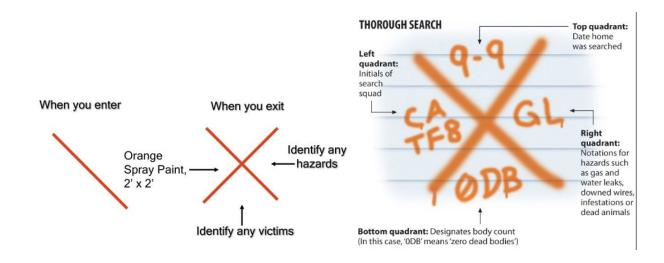
# **HULL EMS ASSOCATION**

President	Rick Kattenburg	541-7313
Vice President	Cory De Wit	470-4333
Treasurer	Jeff Verdoorn	470-5825
Secretary	Wanda Oostra	441-5214

# URBAN SEARCH AND RESCUE TEAM (USAR)

Contact Sioux County Emergency Management for deployment of our Regional Iowa USAR/ Heavy Rescue team.

# USAR Marking System:

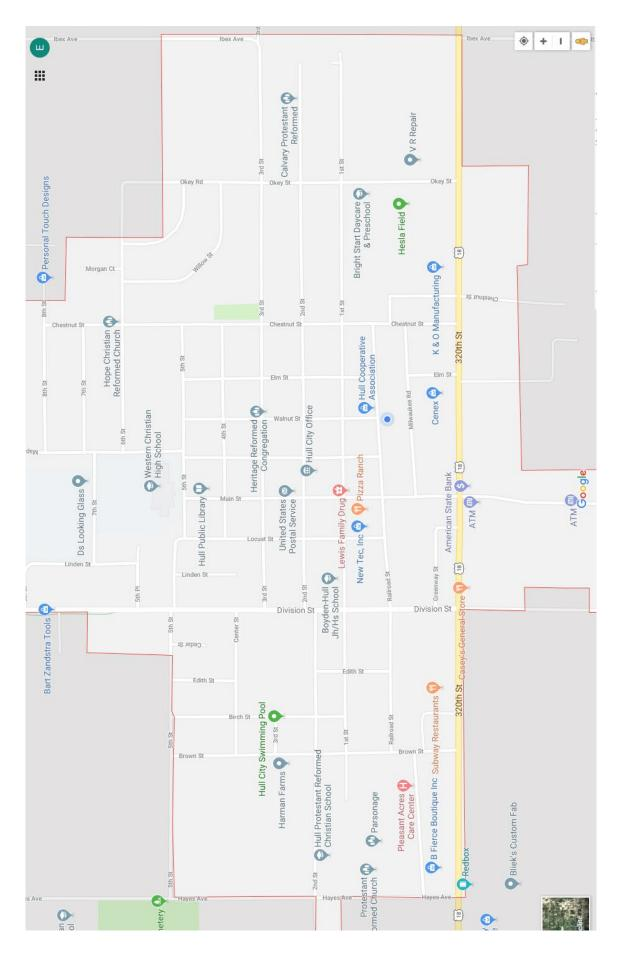


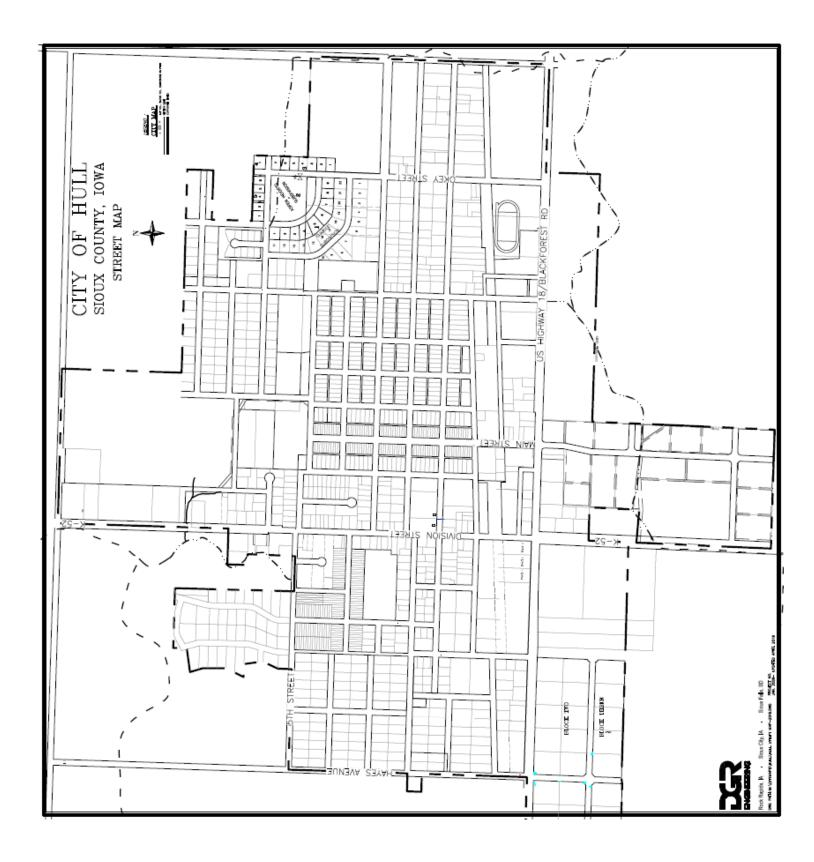
# DRONE DEPLOYMENT

Contact Sioux County Emergency Management for deployment of Drone to aid in initial disaster size up and damage assessment

# **CITY MAPS**







# **PUBLIC UTILITIES**

Below is a listing of the utilities in the City of Hull, which should be contacted as soon as a major disaster occurs to eliminate the possibilities of further disaster.

# WATER AND WASTEWATER

City of Hull

# **ELECTRICAL**

# **NATURAL GAS**

# **TELEPHONE**

In case of power outage, Sioux County Emergency Management also has access large portable generators

### **VOLUNTEERS**

All volunteers **MUST** report to the Command Center to check in and receive an **Identification Pass** so they can be directed to the desired location for assistance. All volunteers must also report to the Command Center when leaving the disaster area. Mass quantities of Identification Passes are available by contacting Sioux County Emergency Management.

# **PUBLIC INFORMATION & NEWS MEDIA**

A Public Information Officer (PIO) will be established by the Disaster Service Committee. All news media personnel **MUST** report to the Public Information Officer at the Command Center, It is critically important that **ONLY** the Public Information Officer informs the public of any information related to the disaster response.

The news media will be used as a communication avenue to relay pertinent information to the general public. Other sources of mass communication such as **local radio** and **social media** may also be used to keep the general public informed.

In the event that electronic or digital communication are unavailable, written communication in the form of **newsletters or town meetings** will be held to keep residents informed in the disaster response efforts.

# PROTECTIVE SHELTERS/BUILDINGS

It is the duty of the City Office personnel to open front doors of the Community Building so people can use basement for protection.

Community Building	1135 Main Street	439-1521
Western Christian High School	025 Eifth Street	420 1012
J		
Boyden Hull High School	723 First Street	439-2440
Hull Christian School	. 1301 Fifth Street	439-2273
Hull Protestant School	. 218 Second Street	439-2490
Trinity Chr. High School	.1811 Hayes Ave	439-1921
First Reformed Church	911 Second Street	439-1263
First Chr. Ref. Church	1121 Fifth Street	439-1626
American Reformed Church	622 First Street	439-2058
Hope Christian Ref. Church	1407 Sixth Street	439-1201

An overall county shelter list is available in the County Emergency Management Office. This includes all locations outside of Hull: 712-737-4010

Accountability – The Command Center will establish a **shelter director** at each shelter. The director will be responsible for recording the names of each person(s) staying at the shelter and be in communication with the command center on the needs of the shelter.

# **EVACULATION PLAN**

In the event the town or portions of the town need to be evacuated the following plan will be implemented:

- A **location (community shelter)** will be established by the command center for residents to assemble to be transported outside the community to be picked up by family members.
- The command center will **establish a team** to coordinate and record the names of all evacuees and the location they were transported to.
- Possible locations to use as drop off/pick up points outside of City of Hull include:
  - o Te Slaa Trucking (West)
  - Van's Implement (East)
  - o Rolling Hills Golf Course (North)
- Busing

0	Boyden Hull Community Schools	439-2711
	<ul> <li>Dwayne Van Leeuwen – bus coordinator</li> </ul>	470-3495
0	Western Christian High School	439-1013
	■ Rog De Groot – bus coordinator	470-4991
0	Hull Protestant Reformed School	
	<ul> <li>Mike De Jager – bus coordinator</li> </ul>	541-2368
	<ul> <li>Jesse Pollema – bus coordinator</li> </ul>	470-5541

# **EQUIPMENT**

Below is a resource list of equipment that could be made available if needed. All Equipment must be checked in at the Command Center or Staging Area. Equipment information such as Hours/Miles/Condition must be recorded at time of check in.

PAYLOADERS, BOBCATS, FORKLIFTS:	
City of Hull	439-1521
Joe Vollink	470-0256
B & M Concrete	439-1363
Bruce Marra	441-3501
Berghorst & Son	439-1876
Dave Van't Hul	470-2652
Boer & Sons, Inc	725-2364
Jerry Boer	348-1337
Darwin Boer	348-3413
Cuperus Construction	439-1021
Lynn Cuperus	470-1307
Hull Coop	439-2831
Mark Hoekstra	470-2482
New Tec	439-0505
Orlin Oostra	441-5081
Van Voorst Concrete	439-2065
Marlin Van Voorst	348-2376
Mark Van Voorst	441-0911
Van's Implement	439-2641
Matt Vande Hoef	
AgriVision Equipment	726-3261
TRUCKS:	
City of Hull	439-1521
Boer & Sons, Inc	
Jerry Boer	348-1337
Darwin Boer	348-3413
Joe Vollink	470-0256
Van Zee Enterprises, Rock Valley	476-2063
GENERATORS:	
City of Hull	439-1521
Sioux County Emergency Management	
Art's Electric	
JElectric	
Local Farmers	

NOTE: When notifying the portable fuel units, be certain to inform them to make detail notes as to whom, what, when and where.

PORTABLE FUEL UNITS: (Tankwagons)	
Hull Coop Association	439-1140
The Station	439-1020
Coop Gas & Oil, Sioux Center	722-2501
PORTABLE POTS:	
Bernie's Biffies, Rock Valley	
Nathan Hoekstra	470-4836
Devin Hoekstra	541-7441
Lindblum Services, Sioux City	712-276-8900
Spot-A-Pot, Kingsley	712-378-2088
POTABLE WATER:	
Culligan Water Conditioning Systems	737-2923
TENT RENTAL	
Rent-All Center, Sioux Center	722-3928
Midwest Tent Rental- Stan Wynia, Maurice	441-1308

# POSSIBLE DEBRIS COLLECTION SITES

- Commerce Center Industrial Park
- Agropur lot south of Main Street Storage
- Hull Coop Property just north of grain silos (old lumberyard site)
- Liberty Heights Residential addition

# LOCAL CONTACT INFORMATION

Pleasant Acres		439-2758
EJ Miedema	548-6016	
Vera Dieck	540-3737	
Aspen Heights		439-6715
Amy Emerick	712-324-5041 Cell348-0650	)
	712-899-0212	
Hope Haven, Northside Court.		439-2261
Homestead Cooperative		439-2212
Hendrene Zoet	439-2825	
Cliff Koele	470-0071	
Wilmer & Betty Pollema	439-1008	
Colony House		439-1077
Virginia Linneman	439-6993	
Galen Drent	348-0669	
Boyden-Hull School		439-2440
Hull Christian Grade School		. 439-2273
Randy Ten Pas	470-2730	
	470-2686	
Western Christian High School		. 439-1013
Principal		
Kathy Mouw	470-6891	
Hull Protestant Grade School		439-2490
Loren Gritters	439-2032	
Chad Uittenbogaard	439-2258	3
Trinity Christian High School		439-1921
Jim Regnerus	470-0424	
	449-8088	
Bright Start Preschool & Dayca	ıre	439-1683

BUSINESSES:	
The Foreign Candy Company	439-1496
Agropur	
Formosa Foods	
K & O Mfg.	
Casey's General Store.	
Cenex Convenience Store.	
The Station.	
Pizza Ranch.	
Hull Food Center.	
Rolling Hills Country Club	
CHURCHES:	
American Reformed Church439-2058	
Donna Wallenburg	
Calvary Protestant Reformed Church 439-6070	
Steve Westra	
Pastor Brummel	
1 astor Brummer003-2/1-3092	
First Christian Reformed Church439-1626	
Rev. Loren Kotman	Home 439-2345
First Reformed Church	
Vacant	
Bruce Ewoldt	
Bruce Ewoldt	
Heritage Reformed Church	

# **DAMAGE ASSESSMENT**

Local government officials will conduct an initial damage assessment using all available resources (fire, sheriff, etc.) as soon as possible following a disaster. This initial report will be submitted to the Director, who in turn will advise the State agencies of the situation. This report is necessary to support requests for aid from the State and Federal levels. Assessment forms are available from the Sioux County Emergency Management Office.

# LOCAL ASSESSMENT TEAM

Mayor Fire Chief/Designee Real Estate Agents Insurance Adjusters

COUNTY ASSESSMENT TEAM Sioux County Emergency Management Nate Huizenga, Director

State assessment forms are available from the Sioux County Management Office 712-737-4010

# DAMAGE ASSESSMENT DATA

Information obtained	from:									
Information received	by:									
	- J ·			ne						
		Aerial Inspection								
		Date of Incident_								
		Date of Survey								
Type of Disaster: (m			J							
Flood Torr	nado High	h Winds	Hail B	Blizzard						
Other:										
Location of Disaster:										
Impact on Individuals										
1. Number o										
2. Number o			<del></del>							
4. Number o	_									
5. Number E										
6. Number Sh			<u></u> -							
7. Number M	~ -									
8. Number el	· —									
9. Number of	1 2									
a. Expect	ted Duration _									
Category of Damage:										
	Home/Apart	Mobile Hms	Business	Other						
Major Damage										
Minor Damage										
% of Ins coverage % of alternate										
living expense										
% with flood ins.										
TOTAL LOSS										
Temporary Housing 1										
	Tected % High_	% Me	dium	% Low						
Impact Statement										

# PUBLIC LOSS/DAMAGE

		ESTIMATED	INSURANCE		MAJOR
	ITEM	COST	COVERAGE	LOCATION	MINOR
Debris Clearance					
Protective Measure					
Road Systems					
Water Control					
Public Buildings					
& Equipment					
Public Utility					
System					

Impact Statement	 		

# Equipment Check In Log

Owner Staging	Initials	KK																	
Owner	Initials	HVD																	
	Other Notes	Came w/ bucket&forks, 3/4 tank fuel																	
Hours/	Miles	1021 hrs																	
	Owner	MKC Digging, Inc.																	
)	Equipment	- Deere 624K																	
-	Date Time	8:30am																	
-	Date	5/25																	

# Emergency Shelter Accountability List

Shelter Location				
Date	Time Period			Shelter
		Check In	Check Out	Director
Name			Time	
example: John Doe		6:50pm	8:15am	KVV
		21222		

# Transportation Accountability List

Date	Time Period		Transportation							
			Drop Off		Director					
Name		Time	Location	Bus ID	Initials					
example: John Doe		7:35 PM	Te Slaa Trkng	BH #14	KVV					
					<del>                                     </del>					
					$\vdash$					
					$\vdash$					
					$\vdash$					